## PEOPLE ASSISTED THROUGH FOOD DISTRIBUTION **BENEFICIARIES** 210,000 | 190,000 180,000 140,000 140,000 140,000 150,000 120,000 114,000 103,000 90,000 80,000 60,000 30,000 MAY JUN JUL APR

NET FUNDING REQUIREMENTS **Emergency Operation 200925** \$**15.3**m (77%) Net Funding Requirements 19.8m: \$**4.5**m

**ERATING**ARTNER 2 Partners • Tahir Azzawi Charity **Organization** COOP (STACO) LibAID



## **2016 FUNDING of WFP-LED SECTOR**

**OPERATIONAL CHALLENGES** 

**Insecurity** 

**Operating** 

Remotely

**Humanitarian** 

Access

\$

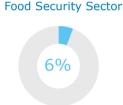
Resources

**Port** 

**Access** 

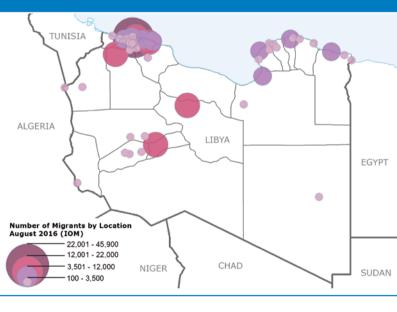
**Economic** 

**Volatility** 



Received: \$2.5m Requirements: \$38.5m

**MIGRANT CONCENTRATION** 



**277,000 migrants** (IOM, August 2016)

## WFP LEVEL 2 EMERGENCY

SINCE 26 NOVEMBER 2014

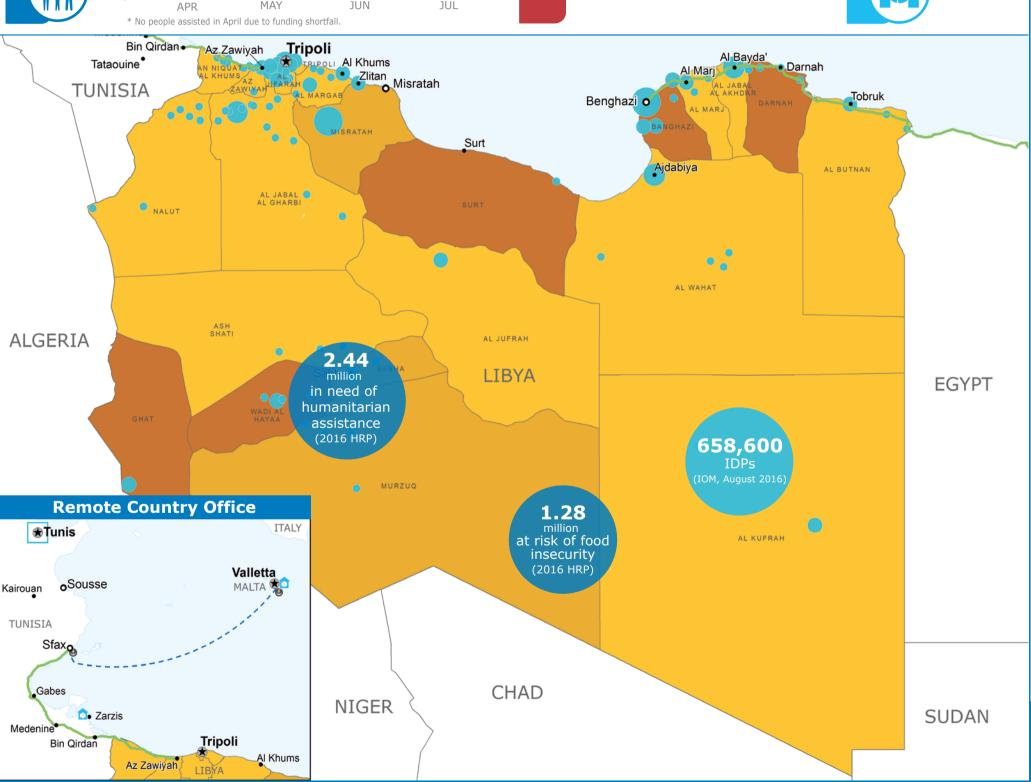


1 EMOP 200925

http://documents.wfp.org/stellent/groups/public/documents/ep/WFP284303.pdf

Check the **COUNTRY BRIEF** https://www.wfp.org/countries/libya Produced by the WFP Operations Centre (OPSCEN) jointly with Country Office and Regional Bureau Cairo


This dashboard is based on best available information at the time of production. Future updates may vary as new information becomes available



**DING**- Feb 2017












Small Town

National Capital — International boundary Major Town Province Boundary Intermediate Town

or boundaries. © World Food Programme 2016



The designations employed and the presentation of material in the map(s) do not imply the expression of any opinion on the part of WFP concerning the legal or constitutional status of any country, territory, city or sea, or concerning the delimitation of its frontiers

Sources: WFP, UNGIWG, GAUL, GLCSC, OCHA, MSNA/HNO, IOM