**Estimation based on the latest WFP

Contact Line

contact line

Area along the

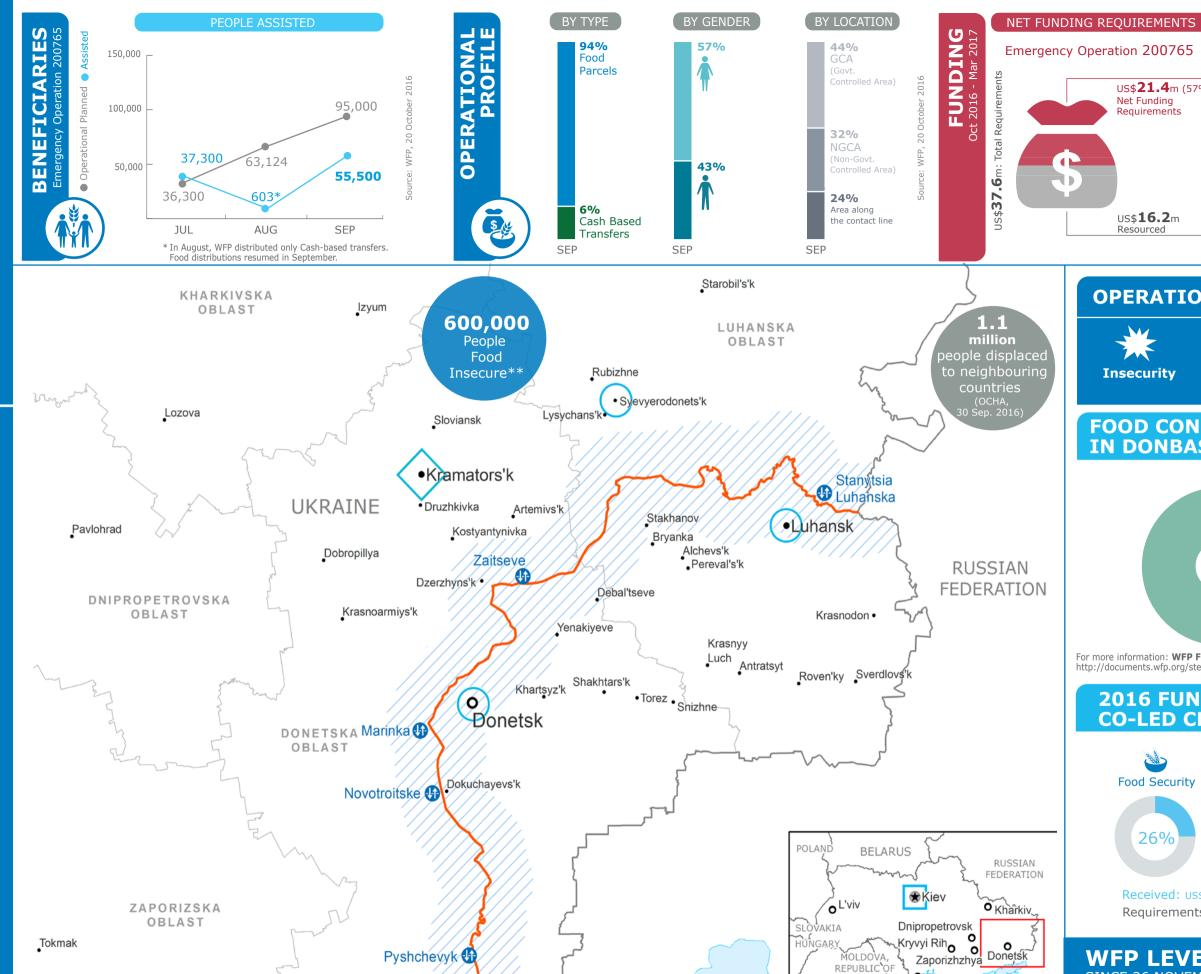
Crossing Point

and REACH assesments

Country Office

Area Office

Sub Office



International Boundary

Oblast Boundary

Mariupol•

National Capital

Major Town

Small Town

Intermediate Town

Sources: WFP, UNGIWG, GAUL, OCHA, GLCSC The designations employed and the presentation of material in the map(s) do not imply the expression of any opinion on the part of WFP concerning the legal or constitutional status of any country, territory, city or sea, or concerning the delimitation of its frontiers or boundaries. © World Food Programme 2016

ROMANIA

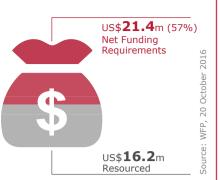
Odessa

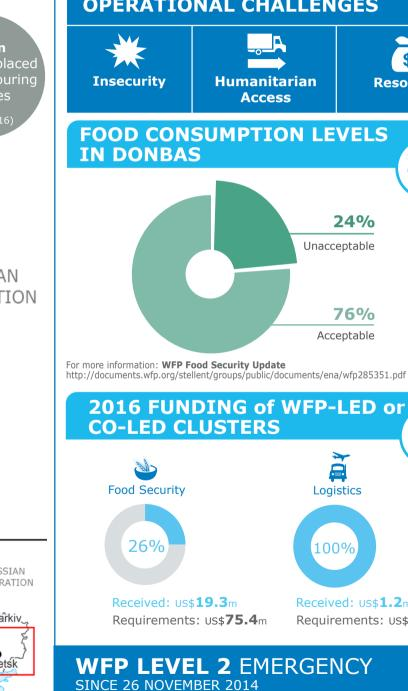
2016 PROJECT RESOURCES

Special Operation 200821 Logistics Cluster

59%

Received: Total Requirements: US\$**1.4**m US\$**2.4**m



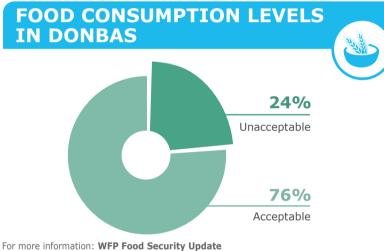


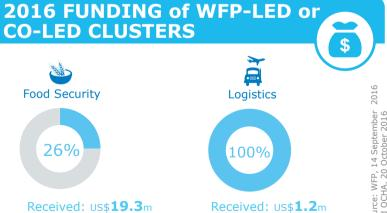
OPERATIONAL CHALLENGES



Humanitarian **Access**







Requirements: US\$1.2m

WFP LEVEL 2 EMERGENCY

For more information, see the **SITUATION REPORT** and **COUNTRY BRIEF** www.wfp.org/countries/ukraine

Country Office and Regional Bureau Cairo

This dashboard is based on best available information at the time of production. Future updates may vary as new information becomes available.

Produced by the WFP **Operations Centre (OPSCEN)** jointly with