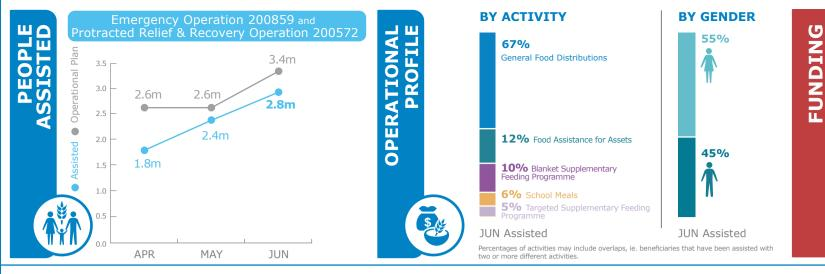
Field Office



Emergency Operation 200859 and Protracted Relief & Recovery Operation 200572

S August 2017 - January 2018
US\$186m
Net Funding Requirements

2017 operations 46% funded

2017 FUNDING REQUIREMENTS

Special Operation 201029

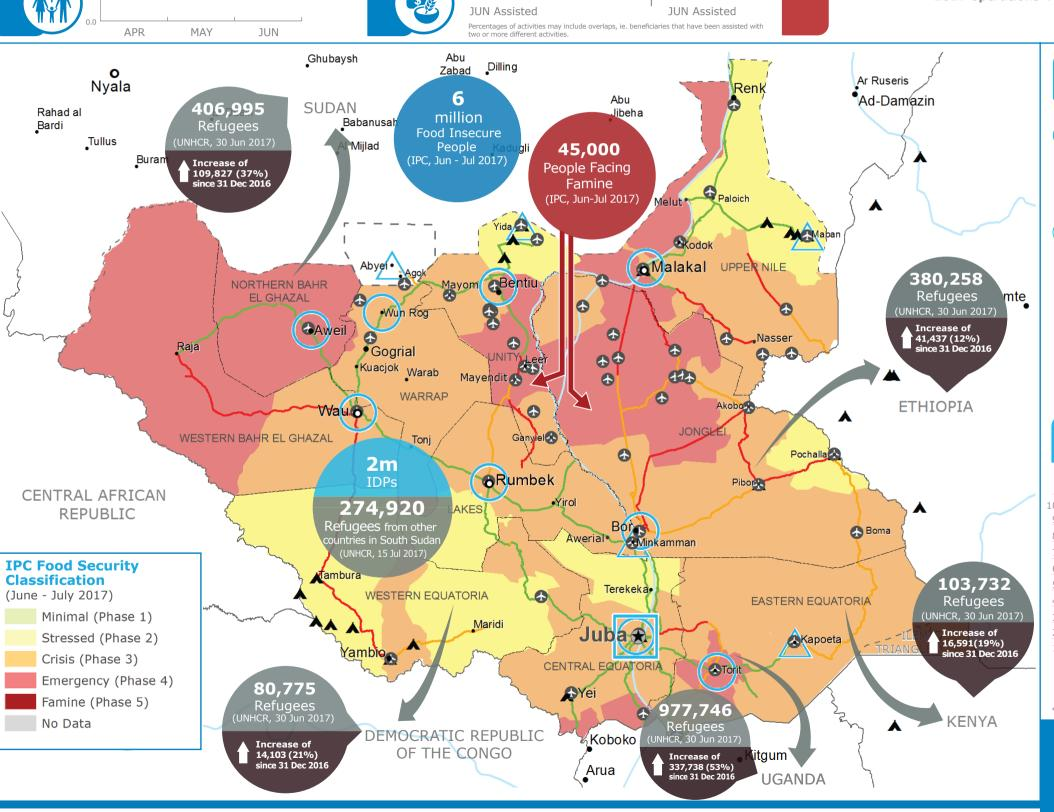
74%

Received: Total Required: US\$43m

Special Operation 200379

4%

Received: Total Required: US\$1m US\$25m



State Boundary

WFP-LED & CO-LED CLUSTERS



(2017)

Organizations Supporte

Requirements: US\$27m

Received: US\$22.9m



UN Humanitarian Air Service (UNHAS)



Organizations Served

207

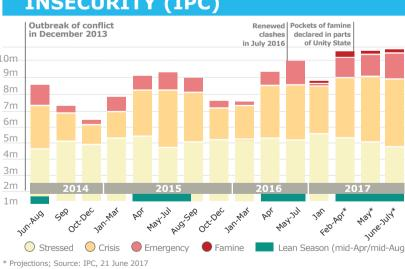
201

192

APR MAY JUN

Sources: OCHA FTS, 25 July 2017; Clusters, 21 July 2017

HISTORICAL FOOD INSECURITY (IPC)



WFP LEVEL 3 EMERGENCY

SINCE 23 DECEMBER 2013

For more information, see the **SITUATION REPORT** and **COUNTRY BRIEF** www.wfp.org/countries/south-sudan



EMOP 200859

documents.wfp.org/stellent/groups/public/documents/ep/WFP284303.pdf

Produced by the WFP **Operations Centre (OPSCEN)** jointly with <u>Country Office and Regional Bureau Nairobi</u>

This dashboard is based on best available information at the time of production. Future updates may vary as new information becomes available.

Country Office Road Open

A Refugee / IDP Camp
Sub Office Closed Road

DINHAS Connection

National Capital International Boundary
Internediate Town
Intermediate Town
Intermed

Small Town

Road with Limited Access

The designations employed and the presentation of material in the map(s) do not imply the expression of any opinion on the part of WFP concerning the legal or constitutional status of any country, territory, city or sea, or concerning the delimitation of its frontiers or boundaries. © World Food Programme 2017